Shuswap Trails 15th Annual 2019-2020 - Progress Report

Updated: October 19, 2020

Presented by: The Shuswap Trail Alliance

www.shuswaptrailalliance.com



Weytkp... (hello)

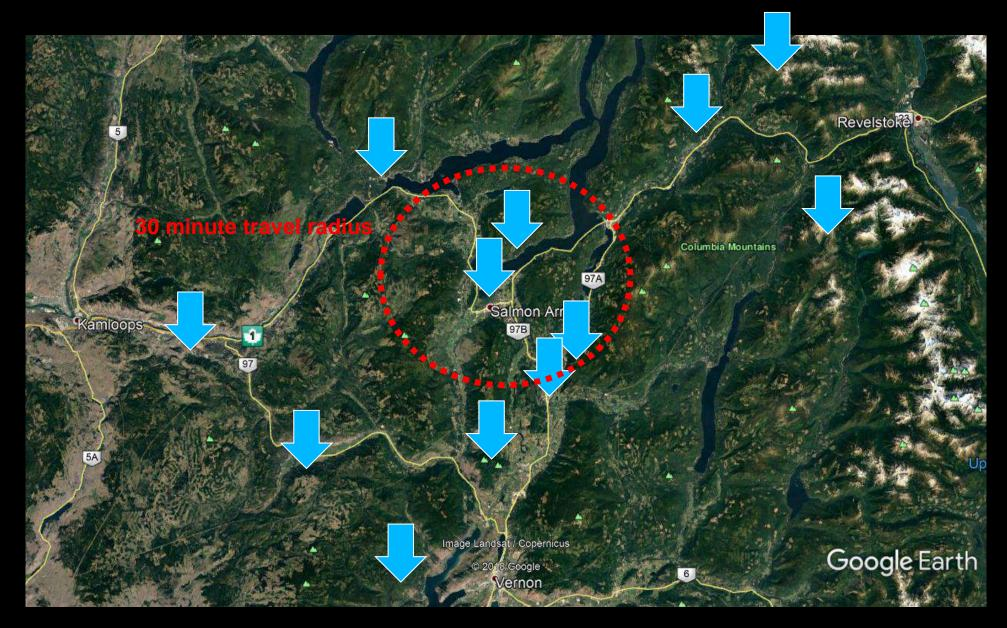


You are in Secwepemc Territory. . .



15 years ago...

- Isolated local priorities
- 2002 Shuswap
 Tourism Opportunity
 Strategy
- CSRD Parks planning
- Pre-Olympic priorities
- 2005 round table discussion re: trails
- 2006 feasibility study
 & community consult
- BC Trails Strategy





The Shuswap Trail Vision...

Establish the entire Shuswap Watershed as a united destination trail centre known for its active lifestyle, vibrant culture, natural beauty, and commitment to sustainable ecology



Well designed, Well signed, Well maintained, Well promoted





The Shuswap Trail Alliance. . .

the organizational body (formed in 2005) through which local and regional leadership work together to develop and implement the Shuswap Trails Strategy. . .

. . .as First Nations, stewardship, government, industry, business, and community stewardship organizations and individuals.

5 Core Pillars...

- 1. Regional Collaboration
- 2. Trail Stewardship
- 3. Environmental Adaptive Planning
- 4. Experience Development
- 5. Capital projects/technical trail services





Shared tools...

- Regional trail strategy
- Shuswap Trail Protocol
- Design standards
- Sign standards
- Environmental adaptive plan
- Trail development team & tool room
- Trail stewardship program
- Experience programs
- Shuswap trail guide & website
- www.shuswaptrails.com
- trailreport@chuewantraile.com

Shuswap Trails Strategy and Roundtable

The purpose of the strategy is to protect, enhance and recognize trails as an integral part of the Shuswap lifestyle, culture and economy.

- ensure trails are appropriately authorized, mapped, developed, maintained, and promoted,
- protect and promote First Nations interests,
- reduce/repair ecological damage from all trail use,
- manage land access appropriately
- demonstrate collaborative management
- provide stability and security to all who invest in them.



Working Together. . .



February 2019 Regional Trail Strategy and Roundtable

... Y'icwetsutce (taking care of the land)



Letter of Understanding

- Work together
- Y'icwetsutce (Stewardship)
- Recognize FirstNations Title & Rights
- Collaboration
- Respect

Shuswap Regional Trails Roundtable



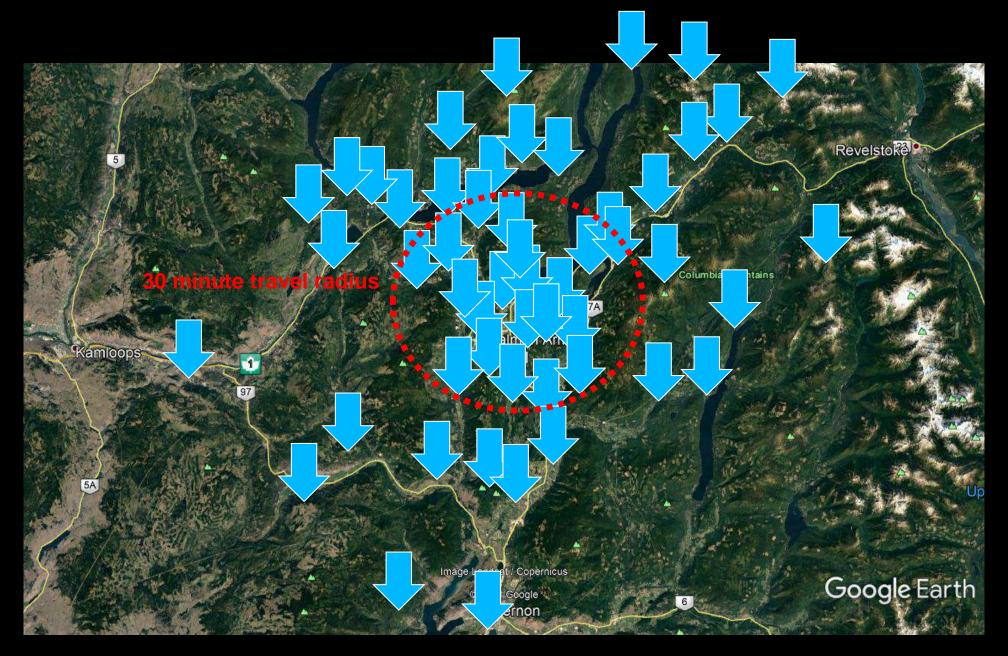
November 2019 Regional Trail Strategy and Roundtable at Sunnybrae Hall

Roundtable 2020 – Dec 2nd via Zoom

The outcome ~ with partners ~ since 2006...

- Over 380 greenway trail projects together. . .
- 11 signature trail systems, 135 regional trails
- 143 km of new trails valued over \$2.5 million
- Over 1812 trail signs, 6200 blazes, 26 kiosks
- Emerging four-season trail based marketing
- \$5,457,000 in leveraged cash/in—kind investment



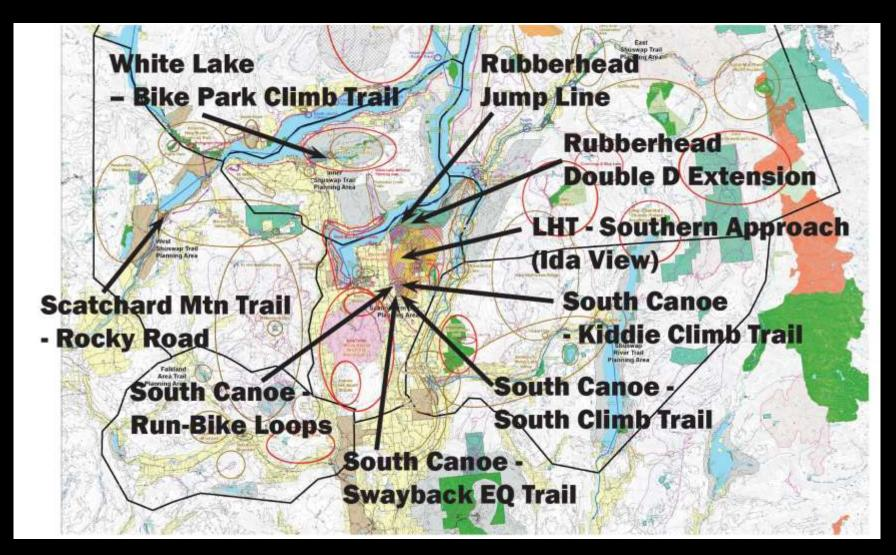




And in 2019 we worked on...

- over 85 projects with over 54 partners
- built 10 new trails totaling 14,678 meters
- 386,680 m maintenance
- 3 new boardwalks & 1 bridge
- 185 new trail signs
- 34,459 meters planned, 21 new trails
- 66 volunteer days, 424 people, 200 youth
- 5 recreational access plans
- 8 conservation projects
- 2 legacy trail concept proposals
- 1 international partnership

Trail Projects























185 new signs















5 structures







- maintenance























- planning...

- partnerships











2020 To Date...





2020 Trail Projects **Eagle Pass Mtn Skimikin Lakes Owlhead Trail Trails North Fork Wild Scatchard Mtn** Rubberhead Mt McPherson **Trail Master Plan Trails Larch Hills Joss Pass** Salmon Arm **Traverse Cemetery Trail South Canoe Trails** Glenemma Rec Sicamous-to-Site & Trails Plan **Armstrong Rail Trail Thomas-Hayes**

2020 Trail Projects... 6 new trails, 6000 metres...













2020 Trail Projects...continued...and maintenance!











West Bay Connector Pathway. . .



Secwepemc Landmarks Project...



Secwepemc Landmarks Project...



McAbee Fossil Beds...

















Active Transportation Planning...



Shuswap North
Okanagan Rail Trail
(Sicamous-to-Armstrong)

ShuswapNorthOkanaganRailTrail.ca

















MAILALLIANCE

MARA LAKE

Invest in the legacy of the SHUSWAP NORTH OKANAGAN Rail Trail

The Sicamous-to-Armstrong Rail-Trail is in the Splatsin traditional territory of the Secwépenic Nation.

Above image looking South from Hyde Mountain Lookout high above the Shuswap North Okanagan Rail Trail Confider.







Walking together for our future.

Join the virtual trail.

Working Together. . .

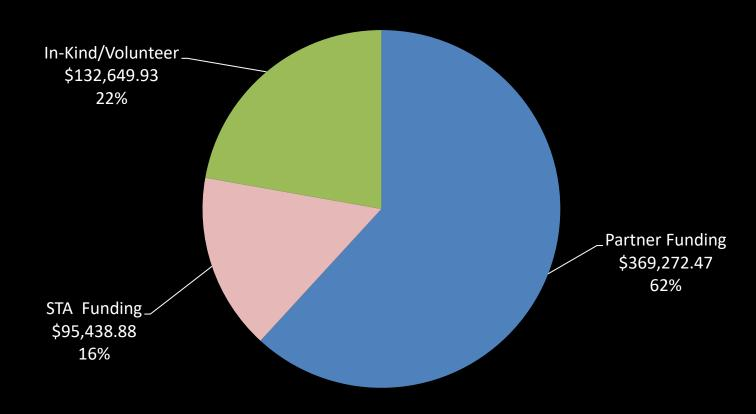


Leveraged Resources 2019...

- BC Parks Parks Enhancement Fund
- BC Rural Dividend Program (MFLNRO)
- BC Timber Sales
- Backcountry Horsemen of BC Shuswap & North Ok.
- Bike-for-Your-Life, Lewiston Ultra, Salty Dog
- Canada Summer Jobs
- Community Fundraising
- CSRD Parks Area C, D, E, F
- City of Salmon Arm
- City of Enderby/RDNO Area F Parks
- Columbia Shuswap Invasive Species Soc.
- District of Sicamous
- EQ Trails Association
- Horse Council of BC
- North Shuswap Lions Club
- Recreation Sites and Trails BC
- Salmon Arm MRDT Funding (Hotel Tax)
- Shuswap Bike Club
- Shuswap Community Foundation
- Shuswap Lady Striders
- Shuswap Tourism
- And Community, Volunteers, In-kind

Total Leveraged Value in 2019 \$597,361





Looking Ahead...



Shuswap Trails Roundtable 2019



2020 - 2023 Priorities...

- Facilitate Regional Trails Roundtable
- Protect Secwepemc Values/Interests
- Take Care of the Land (Y'icwetsutce)
- Expand Structured Adaptive Planning
- Implement Access Mgt. Priorities
- Maintain & Build Community Trails
- Grow Volunteer Trail Stewardship
- Support Active Transportation Plans
- Advance Community-to-Community
 Trail Connectors (Rail Trail, West Bay)
- Support Secwepems Landmarks



Priorities in 2021...

- Sicamous-Armstrong Rail Trail
- Secwepemc Landmarks Project
- South Shuswap Destination Trails Plan
- East Shuswap Alpine Rec Access Plan
- Larch Hills Traverse Ida View
- Rubberhead Additions
- Kela7scen (Mt Ida) Plan
- West Bay Trail Corridor Plan
- Loftus Lake Trail Plan
- Glenemma Trails Plan
- Scatchard Mtn Road Master Trail Plan
- North Shuswap Lee Creek Trail Plan
- Shuswap Blueways Mini-Guide
- Eagle Pass Adaptive Mgt Plan
- and more, watch for updates...



ACTION


- Use the trails
- Tell others about the trails
- Join a local trail organization
- Speak with our elected officials
- Become an Alliance member
- Volunteer become a steward
- Make a charitable contribution

Shuswap Trail Legacy Fund



www.shuswapfoundation.ca





Love Your Trails...

Help build trails in 2021

- \$5 posts a blaze
- \$10 digs the tread
- \$20* buffs a whole metre
- \$50* caps it in gravel
- \$100* decks it with boardwalk

Make your contribution at...

www.shuswaptrails.com

Shuswap Regional Trails



Please visit...

ShuswapTrails.com



New Business

Guest Speaker Victor Cummings

Discussion about Rail Trail Greenways



MOTION

To Adjourn?
Second? All in favour? (Zoom Poll)



Thank You!