# Shuswap Trails 11<sup>th</sup> Annual 2015/2016 Progress Report

March 02, 2016

Presented by: The Shuswap Trail Alliance www.shuswaptrailalliance.com







#### 10 years ago...

- Isolated local priorities
- 2002 Shuswap Tourism Opportunity Strategy
- CSRD Parks planning
- Pre-Olympic priorities
- 2005 round table discussion re: trails
- 2006 feasibility study
   & community consult
- BC Trails Strategy



#### The Shuswap Trail Strategy. . .

Establish the entire Shuswap Watershed as a united destination trail centre known for its active lifestyle, vibrant culture, natural beauty, and commitment to sustainable ecology



#### Well designed, Well signed, Well maintained, Well promoted



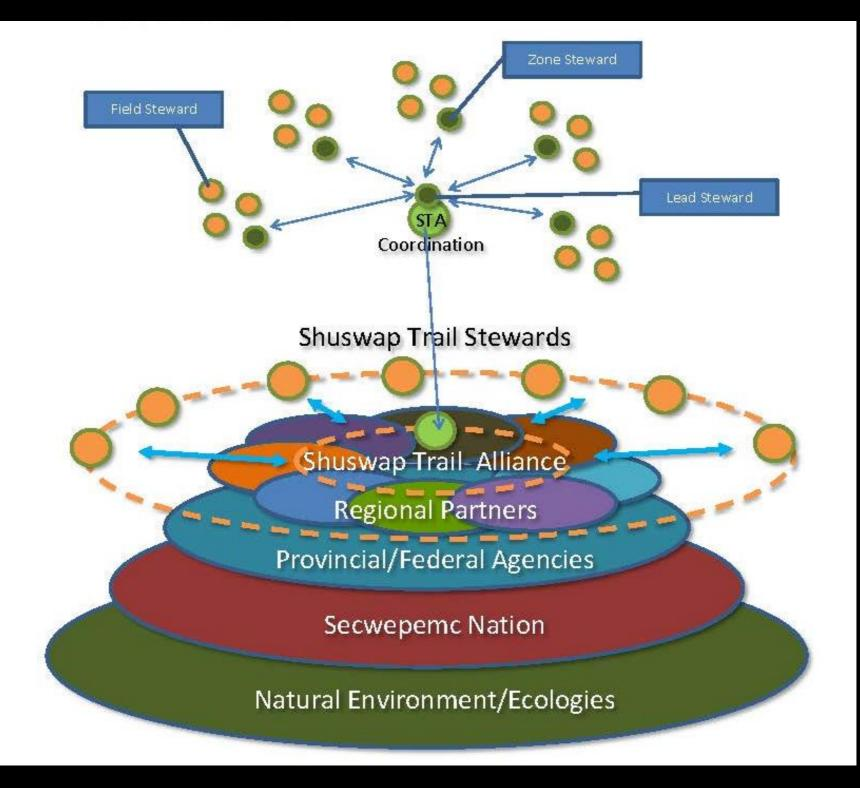


#### The Shuswap Trail Alliance. . .

the organizational body (formed in 2005) through which local and regional leadership work together to develop and implement the Shuswap Trails Strategy. . .

. . .as First Nations, stewardship, government, industry, business, and community stewardship organizations and individuals.

# Weaving it Green for Generations in a spirit of respect, cooperation, and stewardship





#### Shared tools...

- Regional trail strategy
- Shuswap Trail Protocol
- Design standards
- Sign standards
- Environmental adaptive plan
- Trail development team & tool room
- Trail stewardship program
- Experience programs
- Shuswap trail guide
- www.shuswaptrails.com
- trailreport@shuswaptrails.com

#### The outcome ~ with partners ~ since 2006...

- Over 200 completed greenway trail projects.
- 11 signature trail systems, over 90 regional trails
- 100+ km of new trails valued over \$1.9 million
- Over 730 new trail signs, 5500 blazes
- Emerging four-season trail based marketing
- \$3,850,000 in leveraged cash/in–kind investment



#### And in 2015 we completed. . .

- 62 projects
- with 49 partners
- 8 new trails, 8,100 meters, 5 locations
- 177,000 meters maintained and upgraded
- 87 new signs, 8 locations
- 49 volunteer events, 437 people, 50% youth



#### And 10 new structures!















#### Projects completed in all 5 Core Pillars...

- 1. Regional Collaboration
- 2. Trail Stewardship
- 3. Environmental Adaptive Planning
- 4. Experience Development
- 5. Capital projects/technical trail services



#### 2015 Regional Collaboration...

- Shuswap Trail Strategy and Roundtable
- Regional trail marketing with Shuswap Tourism
- Healthy Communities Coalition (Active Transport)
- Enderby-Splatsin Riverwalk Extension Plan
- Sicamous-to-Armstrong Rail Trail Initiative
- Shuswap Arts Council 2016 Trail Mix Exhibition
- Stewardship partner support (LHNS, EQTrails, BCHBC, Shuswap Cycling, White Lake, SCAdvisory, SO!, SABNES, Adams River, Skmana)



#### 2015 Trail Stewardship...

- TrailReport@shuswaptrails.com hotline
- Annual stewardship schedule
- Spring "workshop-in-the-woods" training
- Trail Stewardship Advisories
- November Stewardship review
- Trail environmental screening tool (T.E.S.T.)



#### 2015 Environmental Adaptive Planning...

- Trail environmental screening tool (T.E.S.T.)
- Erosion & stream protection upgrade projects
- Invasive plant workshops and pulls with CSISS
- Mara Meadows plant survey and terrain study
- Owlhead/Cummings access management plan
- Adams River pictograph protection project



#### 2015 Experience Development. . .

- Shuswap Trail Guides with Shuswap Tourism
- ShuswapTrails.com online maps and info
- Trail event tourism with Single Track 6
- Outdoor Education support with S.O.L.F.
- Shuswap Adaptive Trail Rider Society
- Inter-regional Trail Advisory with TOTA
- International exposure Patagonia & FAM support



#### 2015 Trail Development: Regional Highlights...

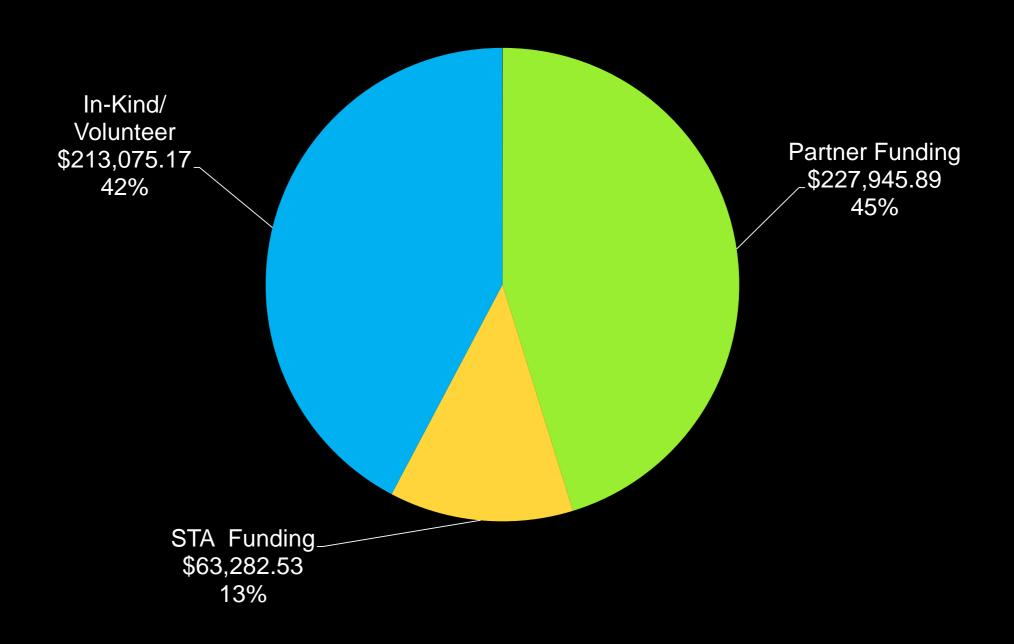
North Fork Wild Conservation Park Trails **Adams River Pictograph Protection Evelyn Falls Trail Eagle River Volunteer Days** Bear Creek Flume Trail Upgrades Plan White Lake Trail Stewards Owlhead/Cummings Management Plan Mt Baldy Lookout Bridge Sorrento Hwy West Trail Plan Rubberhead/Larch Hills/South Canoe Single Track 6 Prep Hyde-Around Addition to LF Park Hill Centre Trail and Stairs Mara Meadows Plant Study Bike & Connector Planning Sicamous-Armstrong Rail Trail Little Mountain Kiosk Signs **Enderby Cliffs replanting** South Canoe Trail Upgrades & Additions Enderby Splatsin Riverwalk Plan mage © 2014 Province of British Columbia Image © 2014 DigitalGlobe Image City of Salmon Arm Imagery Date: 5/24/2007 50°47'23.29" N 119°13'23.22" W elev 538 m eye alt 95.11 km 🔾



#### Leveraged Resources...

- Community Fundraising
- CSRD Parks Area C, D, E, F
- City of Salmon Arm
- City of Enderby/NORD Area F Parks
- Rec Sites and Trails BC, BC Parks
- BC Healthy Communities
- Salmon Arm Savings & Credit Union
- Shuswap Community Foundation
- National Trails Funding Program
- Horse Council of BC & BCHBC
- Community, Volunteers, In-kind

#### 2015 Project Value: \$504,303.58



#### What has worked...

- Strategic
- Researched
- Collaborative
- Pooled resources
- Comprehensive scope
- Government buy-in
- Triple bottom line
- Inclusive



#### Working together...

- Respect
- Cooperation
- Stewardship



### Growing stewards...

- Target
- Invite
- Train
- Support
- Persist
- Thank



#### Challenges...

- Capacity
- Patience
- Assumptions
- Complexity
- Hard Work
- Bad Work
- Isolation
- Time



#### Lessons...

- You are never alone on the land
- The table is round, and it is big
- Eco-systems and ecologies speak, but quietly
- This is Secwepemc Nation territory
- Respect does not need to wait for policy
- Locally, relationships count, trust takes time
- Together solutions are possible, and stronger





# A few key values...

- Reverence
- Humility
- Respect
- Balance
- Enough
- Gratitude

## The Result... • Joy



#### Looking Ahead...





#### New Trail Targets in 2016...

- North Fork Wild Phase 3
- Owlshead Management Plan
- Eagle Valley Alpine Trails Plan
- Sicamous-Armstrong Rail Trail
- Enderby-Splatsin Trail Sign Plan
- Glenemma Trails Plan
- Larch Hills Traverse Top-O-Sic
- South Canoe Trail Additions
- Rubberhead Black Dog & Climb
- Salmon Arm Bicycle Plan
- Mt Ida Trail Management Plan

#### New Trail Targets in 2016...

- White Lake Trails Planning
- Mt Baldy Trail Addition
- Sorrento Hwy West Trail
- Adams River Pictograph Plan
- Onyx Falls & Ferrell`s Field
- Hunakwa Lake Portage Trail
- Upper Seymour Paddle Trail
- Scatchard Mtn Rocky Road Trail
- Shuswap Trail Mix Art Exhibition
- And more, watch for updates...





#### 2016 - 2020 Priorities. . .

- Mobilize Regional Trail Roundtable and Implement Access Management Priorities
- Grow the Volunteer Trail Stewardship Program and Local Trail Advisories
- Update Regional Greenway Trail Strategy, Business Plan, and Marketing Plan
- Develop and Implement Community Active Transportation Plans
- Advance Community-to-Community Trail Connectors

#### Highlights 2016...

- Trail Stewards Training April 8 & 9
- Provincial Share the Trails
   Workshop May 6 & 7
- Trail Mix Art Exhibition July/August
- Fall Trail Stewards Review Nov 5
- Shuswap Trails Roundtable Nov TBA
- STA Business Plan Update...
- West Bay Trail Connector. . .
- East Shuswap Alpine Trail Management. . .
- And...



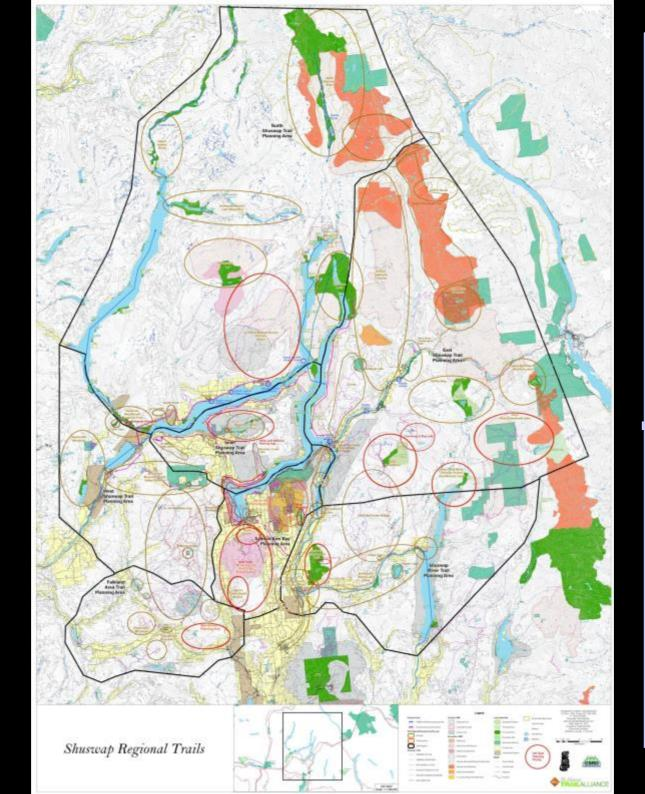
#### Abandoned Rail Trail? Corridor...



#### Abandoned Rail Trail? Corridor. . .




# www.shuswaptrails.com





#### **ACTION**

- Use the trails
- Tell others about the trails
- Join a local trail organization
- Speak with our elected officials
- Become an Alliance member
- Volunteer become a steward
- Make a charitable contribution



#### **Build-a-Metre Campaign**

- Target: \$75,000 in 2016
- \$5 posts a blaze
- \$10 digs the tread
- \$20\* buffs a whole metre
- \$50\* caps it in gravel
- \$100\* decks it with boardwalk

Make your contribution at. . .

www.shuswaptrails.com



#### Thank you!

Please visit...

ShuswapTrails.com