

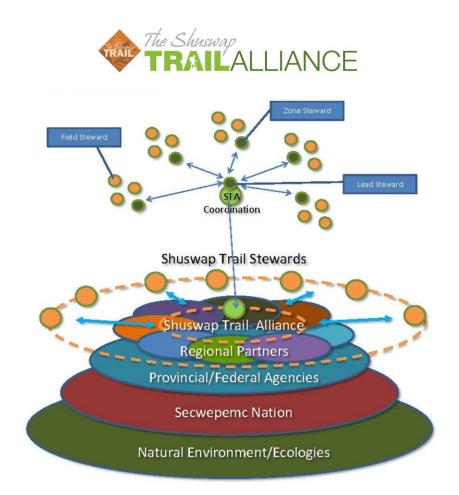
Photo: Scotch Creek Hlina Lookout Trail, North Shuswap

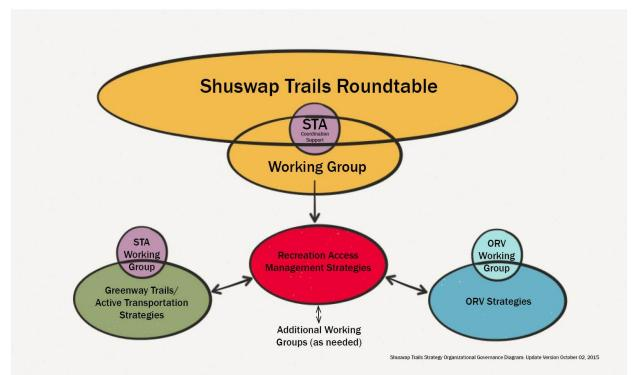
The Shuswap Trail Alliance AGM Report Package 2017

Prepared by: Phil McIntyre-Paul The Shuswap Trail Alliance

Updated Version: March 01, 2017









Shuswap Trail Alliance: Mission & Goals

Updated: February 24, 2014

Values Statement:

To foster a healthy, engaged community in the Shuswap Region – economic/environmental/social – through well designed, maintained, and promoted trails connecting people, culture, and landscape; and to do so through collaboration, stewardship, fiscal responsibility, and economic development.

Mission Statement:

THE PURPOSE OF THE SHUSWAP TRAIL ALLIANCE IS to develop, operate, maintain, and promote a network of non-motorized trails, waterway and hut-to-hut routes throughout the Shuswap watershed region in the Province of British Columbia for educational, recreational, economic, and environmental benefit to the public, and to do so collaboratively through community partnerships.





Goals:

1. Regional Collaboration

- a. development of the regional trails strategy and capital plan
- b. facilitation of regional partners in planning
- c. ongoing relationship development
- d. leveraged capacity of time, talent, and resources throughout the region

2. Trail Stewardship

- a. the framework to support and grow local trail leadership and volunteers,
- b. develop regional stewardship agreements
- c. establish environmental monitoring program,
- d. manage ongoing trail maintenance throughout the region

3. Environmental Screening and Adaptive Planning

- a. determine the ecological suitability of existing and proposed trail alignments
- b. develop adaptive monitoring plans for every trail throughout the region
- c. resource local volunteer monitoring program
- 4. **Experience Development** (supports the work of Shuswap Tourism and regional partners)
 - a. to create targeted online and print tools to share trails (maps, guides, website) with each other and the world
 - b. to increase active, healthy living through promotion of the greenway trail systems,
 - c. to support the growth of local interpretive programs and guides,
 - d. to grow sustainable trail-based business opportunities and service providers,

5. Capital Projects and Technical Trail Services

- a. ongoing research and standards development on trail design best practices
- b. technical knowledge and consultative support (plot, plan, design, and implement sustainable trail and integrated sign programs)
- c. capital project implementation greenway trail design, build, upgrade, restore
- d. annual trail crew programs (summer & winter)

6. Alliance Operations

- a. Organizational coordination
- b. Strategic development
- c. Communications and PR
- d. Financial management
- e. Investment and fundraising
- f. Human resources
- g. Membership services

See annual work plan...



Annual Briefing: Shuswap Trail Alliance

Update: March 01, 2017

Prepared by: The Shuswap Trail Alliance (Contact: Phil McIntyre-Paul, 250-804-1964)

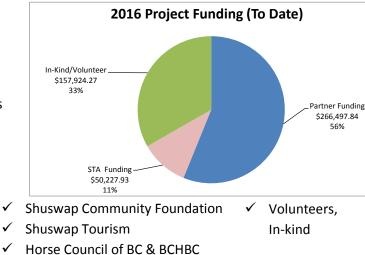
Progress Report:

- (12 years of Regional partnerships intentionally working together through the Shuswap Trail Alliance and annual Shuswap Trail Strategy to improve pathways and trails for walking, cycling, equestrian riding, winter skiing and snowshoeing, and paddling, and work with all user groups to better manage how we relate and move within the wider landscape – with compelling results
- Collaboration includes Secwepemc leadership from Sexqelkemc (Lakes Division Adams Lake, Neskonlith, Splatsin) and Little Shuswap Band, all orders of local government, stewardship organizations, industry, business, provincial land managers, and local advocates. A collaborative approach between non-motorized & motorized trail users has been taken particularly in regard to regional strategic trail planning and wilderness recreational access management.
- **The VISION** (Shuswap Trail Strategy): to establish the entire Shuswap Watershed as a united destination trail centre known for its active lifestyle, vibrant culture, natural beauty, and commitment to sustainable ecology (an economic, social, and environmental vision)
- The Shuswap Trail Alliance: the organizational body (formed in 2005) through which local and regional leadership are working together to develop and implement the Shuswap Trails Strategy.
 . as all orders of government (First Nations, Federal/Provincial, local), industry, business, and community stewardship organizations and individuals. Through the Alliance, trails are now authorized and built to best practices in sustainable design using provincial standards.
- The Shuswap Regional Trails Strategy & Roundtable: formalized in 2015, the purpose of the strategy is to protect, enhance and recognize trails as an integral part of the Shuswap lifestyle, culture and economy. The strategy ensures trails are appropriately authorized, mapped, developed, maintained, and promoted; protects and promotes First Nations interests; reduces/ repairs ecological damage from all trail use; manages land access appropriately; demonstrates collaborative management; and provides stability and security to all who invest in them.
- *The results since 2006* (benefiting every region) by working together, we have:
 - ✓ 270+ completed greenway trail projects (plans, projects, repair, promotion, programs)
 - ✓ 11 signature trail systems, over 100 regional trails, in all seven sub-regional areas
 - ✓ 110 km of new trails valued over \$2.11 million; and 250+km improved trail management
 - ✓ 10 environmental plans, 8 restoration projects, 17 adaptive trail monitoring locations
 - ✓ Over 1100 trail signs, 5500 blazes, 25 trailhead kiosks, 1 trail report hotline
 - ✓ Emerging four-season trail based marketing (trail guide, website, facebook, maps. . .)
 - ✓ \$4,185,000 in leveraged cash/in−kind investment
- *In 2016* we were able to work on another:
 - ✓ 70 projects
 - ✓ with 75 partners
 - ✓ 10 new trails, 8.2 km, in 7 regional areas, 383 new trail signs
 - ✓ 196+ kilometers maintained, upgraded, repaired
 - ✓ 2 new boardwalks, 10 new trail bridges, 3 sets of stairs
 - ✓ 70 volunteer days, 344 people, including 72 youth

- With targeted outcomes in all 5 core pillars of our strategic plan:
 - ✓ Regional Collaboration (e.g. Shuswap Trail Strategy, Tourism, Rail Trail, Health, SOLF)
 - ✓ Trail Stewardship (e.g. volunteer events, trail report hotline, stewardship training)
 - ✓ Environmental Adaptive Planning (e.g. trail screening tool, CSISS, Pictograph Protection)
 - ✓ Experience Development (e.g. Shuswap Trail Guide/Website, TrailRider, Trail Events)
 - ✓ Capital projects/technical trail services (e.g. North Fork Wild, South Canoe, Mt Baldy. . .)

✓ Leveraged Funding Partnerships:

- ✓ Canada Summer Jobs
- ✓ Community Fundraising
- ✓ CSRD Parks Area C, D, E, F
- ✓ City of Salmon Arm
- ✓ City of Enderby/NORD Area F Parks
- ✓ District of Sicamous
- ✓ Get Youth Working BC
- ✓ Larch Hills Nordic Society
- ✓ Outdoor Recreation Council of BC
- ✓ RBC Foundation
- ✓ Rec Sites and Trails BC & BC Parks ✓ Shuswap Tourism
- ✓ Shuswap Bike Club



✓ Total Leveraged Project Value in 2016:

2016 – 2020 Strategic Priorities:

• Confirmed 4-Year Operational Partnership Agreement in 2016. . .annual contribution includes:

\$474,650.04

- Year 1: CSRD Area C,D,E,F (\$40,000), Salmon Arm (\$40,000), NORD Area F/Enderby (\$10,000), Sicamous (\$5,000); Year 2–4 to include 1-2% annual cost increase adjustment
- Invite new contributing partners to participate
- 2017 Priorities. . . currently over 40 project targets in all regions valued at over \$376,000
 - \rightarrow \$150,000 for Canada 150 Shuswap Trails Legacy Fund Campaign
 - → Facilitate Regional Trail Strategy Roundtable and Pilot Access Management Priorities
 - → Support Sicamous Armstrong Rail Trail Acquisition and Development
 - ightarrow Update Shuswap Trail Inventory with CSRD GIS, and trail guides with Shuswap Tourism
 - → Continue Annual Trail Maintenance Schedule, Stewardship Support, & Trail Report
 - → Continue Ongoing Trail Planning & Capital Project Targets with Regional Partners (See 2016 Shuswap Trails Project Update Worksheet)

• 2016 – 2020 Strategic Priorities:

- → Facilitate Regional Trails Roundtable includes motorized and non-motorized reps
- → Continue to Develop & Maintain community trails as specified by community strategic plans (includes OCP/CCP, Greenways, Active Transportation, Parks, & Stewardship Plans)
- → Implement Access Management Priorities see identified regional hotspots
- \rightarrow Grow the Volunteer Trail Stewardship Program and Local Trail Advisories
- → Update Regional Greenway Trail Strategy, Business Plan, and Marketing Plan
- → Develop and Implement Community Active Transportation Plans (Walk/Bicycle)
- → Advance Community-to-Community Trail Connectors (e.g. Rail-Trail, West Bay. . .)

Shuswap Trails Project SUMMARY 2016 - FINAL Updated: March 01, 2017 - PMCP

Project



	Projects (Completed): 2016	Partner Funding	STA Funded	In-Kind	Chatting		Now	Eix m	Maintain m	Plan m	Signs #
1503		r arther r ununing	STAFundeu	in-Kinu	Status		New m	Fix m	Maintain m	FIAITII	Signs #
	Adams River Pictographs		\$94.50	\$665.19	in progress						
	Art Exhibition 2016 (Trail Mix)	\$5,000.00	\$1,760.16	\$420.76	Invoiced	SCF Grant/SDAC/STA/Shuswap Tourism					
	BC Parks: Planning (General)		\$574.55	\$138.52	ongoing	BCParks/STA/Stewards/Sexq Lakes Div					i
	Business Plan Update (STA)	.		\$1,012.50	2017 finish	STA/CFShuswap/Partners					
	CSRD Parks Trail Consultation - Area A/Golden	\$3,240.00	·	\$1,299.34	Invoiced	CSRD Parks PO#5809/Golden/Area A Partner	s/FBC				
		+) -	\$67.49					30			
		. ,									
		\$6,493.22		•					64300		
	0		* - · - · -		•						<u> </u>
			\$745.17			•		6	30		3
		. ,		\$559.76						1672	
											l
		. ,						175			l
			¢4,000,05	\$700.04		-		175	-	10000	l
			\$1,683.35		•		054	-	-	13000	ł
		. ,		. ,			251	-	-	000	l
		* /		\$615.21			04.4	00 F		600	
				@ E 400 40				33.5			1
			\$700.00	. ,			761			4 4000	4
		\$1,094.30	\$723.98	. ,						14000	}
							10				i
			\$1,342.25		•			520			i
							1494				11
		. ,		•				100			
			• · · · · · · · ·			•					
			\$1,210.65		•						i
		. ,		\$409.46		•				4000	i
				.							I
	, , ,						1900				4
	5	•		\$168.71		-					3
						-		80			7
		\$1,930.80			Invoiced	City SA PO#40218					1
	, 0		\$1,799.33	\$2,101.50		5					l
		\$3,923.06			Invoiced - P			125			1
1531	Salmon Arm - Raven to Park Hill Plan 2015	\$1,802.40			Invoiced	City SA PO#40219				2500	1
1618	Salmon Arm - Rifle Range - Cementery - Ph A	\$7,136.00		\$175.46	Invoiced	City SA PO# 41101	403			1931	1
1306	Salmon Arm - Sign Connections Plan	\$2,634.18		\$1,310.52	Invoiced	City SA PO#33709					184
1528	Salmon Arm - Signs: New Installation 2015	\$4,149.77		\$780.66	Invoiced	City SA PO#40187					ł
1624	Salmon Arm Post Installation - Park Hill E & Coyote	\$6,560.23		\$34.50	Invoiced	City SA PO #41907					64
1621	Salmon Arm Trail Maintenance - Spring 2016	\$4,999.83	\$201.01	\$2,803.43	Invoiced	City SA PO#41405			31910		
		\$2,353.80	\$703.97	\$250.21	Invoiced	City SA/ALIB/NIB/SN/SABNES/Swtz/CP/MoT		1	1	250	
		. ,				•		1	1 1		
	· · ·	Ψ200.00			•			1			[
	•	\$18 308 00									[
	,		Ψ 0,0 -0.00								93
			\$165.07	. ,				ł		10251	30
			ψ105.07	ψι,/ 3/.20			820	ł		10231	4
		. ,	\$1 766 31	\$1 378 11			020	1	+		4
			. ,				2505	22	24000		1
				ψ27,070.09	•		2000		27000		1
			ψ-,007.00		•			1		759	3
				\$790.40		5					<u> </u>
		ψι,ι ισ.ι σ	\$1,927,29							1220	[
					•						[
	Trail Stewards Workshop 2016 (April 8-9)		\$1,061.32	\$1,069.21		STA subsidized/Volunteer/Tim Hortons	80				[
	1616 1629 1440 1625 1605 1605 1605 1601 1625 1605 1605 1605 1605 1606 1620 1623 1601 1620 1302 1604 1603 1603 1603 1603 1603 1603 1603 1603 1603 1603 1603 1603 1603 1603 1603 1603 1604 1622 1641 1622 1643 1624 16258 1622 1643 1621 1526 1611 1610 1310	1618Salmon Arm - Rifle Range - Cementery - Ph A1306Salmon Arm - Sign Connections Plan1528Salmon Arm - Signs: New Installation 20151624Salmon Arm Post Installation - Park Hill E & Coyote1621Salmon Arm Trail Maintenance - Spring 20161532Salmon Arm - West Bay/Peter Janyk Plan 2015	616 CSRD Parks Trail Maintenance - Spring 2016 \$9,130.44 1629 CSRD Parks Trail Maintenance - Fall 2016 \$6,493.22 1440 CSRD Trail Planning: General \$1,500.00 1605 Farrell's Field Planning Review \$2,367.42 Get Youth Working Program \$1,860.00 1633 Larch Hills Nordic - Summer Use Trail Repairs (Wet Fixes) \$680.72 1641 Lee Creek Trail Plan \$750.00 1642 Malakwa Community Park Perimeter Walking Trail 2016 \$1,565.85 1630 McArthur Heights Trail - Switchback Repairs 2016 \$1,262.19 1643 View (LHT) Trail Plan \$1,094.30 1623 Mt Baldy Phase 2 Finishes 2016 \$14,148.44 1301 Ida View (LHT) Trail Plan \$1,094.30 1624 Malakwa Community Park Perimeter Walking Trail \$69,535.09 1620 North Fork Wild - Vhase 3 & 4 Finish - Final \$69,530.00 1631 Larch Pump Track Trails (Blind Bay) - Benches \$1,500.00 1642 Valakom Arm - 18th ST NE to 20 St NE Greenway \$473.07 1640 Onyx Creek Falls Trail - Plan \$750.0	616 CSRD Parks Trail Maintenance - Spring 2016 \$9,130.44 1629 CSRD Parks Trail Maintenance - Fall 2016 \$6,433.22 1629 CSRD Parks Trail Maintenance - Fall 2016 \$6,433.22 1625 Enderby Cliffs - Tplaqin Trail Upgrades \$1,500.00 \$745.17 1625 Enderby Cliffs - Tplaqin Trail Upgrades \$1,860.00 \$680.72 1631 Larch Hills Nordic - Summer Use Trail Repairs (Wet Fixes) \$680.72 \$614 1642 Malakwa Community Park Development Planning 2016 \$1,565.85 \$1,683.35 1642 Malakwa Community Park Development Planning 2016 \$1,684.34 \$1,342.45 1643 Malakwa Community Park Development Planning 2016 \$1,342.45 \$1,342.25 1644 Malakwa Community Park Development Planning \$1,094.30 \$723.98 \$1,342.25 1643 Mt Tuam Pump Track Trails (Blind Bay) - Benches \$1,342.25 \$1,342.25 1643 Wite HPi Trail Plan \$1,994.85 \$1,994.85 1640 My Creek Falls Trail - Plan \$7,000.00 \$1,210.65 1642 Raven Trail - Adaptive Monitoring Plan \$7,000.00 <	16:16 SRD Parks Trail Maintenance - Spring 2016 \$9,130.44 \$3,484.09 16:29 CSRD Parks Trail Maintenance - Fall 2016 \$6,493.22 \$120.00 16:29 CSRD Parks Trail Maintenance - Fall 2016 \$6,493.22 \$120.00 16:25 Enderby Cliffs - Tplaqin Trail Upgrades \$1,500.00 \$745.17 \$1,922.23 16:25 Enderby Cliffs - Tplaqin Trail Upgrades \$1,860.00 \$22,294.25 \$569.76 16:31 Larch Hills Nordic - Summer Use Trail Repairs (Wet Fixes) \$860.72 \$569.76 16:41 Lee Creek Trail Plan \$750.00 \$1,683.35 \$2,511.75 16:30 Machawa Community Park Development Planning 2016 \$1,565.85 \$615.21 16:30 Machawa Community Park Development Planning 2016 \$1,81.48.44 \$5,106.19 13:30 Ho and Phase 2 Finishes 2016 \$18.148.44 \$5,106.19 13:30 Matalwa Community Park Development Planning 2016 \$1,42.25 \$890.23 13:30 Matalwa Community Park Development Planning 206 \$1,342.25 \$890.23 13:30 Matalwa Community Park Development Planning 206.535.09 \$	1616 CSRD Parks Trail Maintenance - Spring 2016 \$9, 130.44 \$3,484.09 Invoiced 1622 CSRD Prail Planning: General \$1,668.12 completed 1625 Enderby Cliffs - Tiplaqin Trail Uggrades \$1,500.00 \$745.17 \$1,922.23 1625 Enderby Cliffs - Tiplaqin Trail Uggrades \$1,860.00 \$745.17 \$1,922.23 1631 Larch Hills Nordio- Summer Use Trail Repairs (Wet Fixes) \$680.72 Invoiced 1631 Larch Hills Nordio- Summer Use Trail Repairs (Wet Fixes) \$1,683.35 \$768.61 completed 1641 Lee Creek Trail Plan \$1,505.00 \$1,683.35 \$768.61 completed 1642 Malakwa Community Park Perimeter Walking Trail 2016 \$1,128.19 \$1,005.39 \$1,005.94 Invoiced 1622 Malakwa Community Park Perimeter Walking Trail 2016 \$1,148.44 \$5,106.19 Invoiced 1623 Malakwa Community Park Perimeter Walking Trail 2016 \$1,242.19 \$1,005.94 Invoiced 1624 Walakwa Community Park Firials Blind Bay) - Benches \$1,017.31 \$1,025.20 \$1,025.20 \$1,025.20 \$1,	Bits CSRD Parks Trail Maintenance - Spring 2016 \$9, 130.44 \$3,484.09 CSRD Parks Porests Bits CSRD Trail Planning: General CSRD Parks Trail Maintenance - Fall 2016 \$6,493.22 \$1,608.12 CSRD Parks Porests CSRD Trail Planning: General S1,500.00 \$745.17 \$1,922.23 Invoiced CSRD Parks Porests Cel Youth Working Program \$1,860.00 \$745.17 \$1,922.23 Invoiced CSRD Parks Porests Cel Youth Working Program \$1,860.00 \$2,294.25 Invoiced CSRD Parks Porests Cel Youth Working Program \$2,294.25 Invoiced CSRD Parks Porests CSRD Parks Porests Cidd Lackerk Trail Plan \$750.00 \$1,683.35 \$768.61 CSRD Parks Porests CSRD Parks Porests Cidd Makwa Community Park Development Planning 2016 \$1,626.19 Invoiced CSRD Parks Porests CSRD Parks Porests Cidd Makwa Community Park Development Planning 2016 \$1,626.19 Invoiced ScrD Parks Porests Cidd Makwa Community Park Perimetre Walking Trail 2016 \$1,626.19 Invoiced ScrD Parks Porests Cidd Marue Highin Trail - Switek (Bind Bay)	1616 CSRD Parks Trail Multimation C - Spring 2016 \$8, 130.44 \$3, 484.09 Invoiced CSRD Parks Presson 1620 CSRD Parks Trail Multimation C - Fall 2016 \$6, 493.22 \$1,000.00 \$1,000.00 \$1,000.00 \$1,000.00 \$1,000.00 \$1,000.00 CSRD Parks Presson CSRD Parks Presson	1615 CSRD Parks Trail Maintenance - Spring 2016 \$9,130.44 \$3,444.09 Hvoiced CSRD Parks Porses Image: Comparison of the co	International and the second	1610 CSRD Parks Trail Maintanuon - Spring 2016 \$1,43.44 \$3,44.40 Invoiced CSRD Parks Parks Trail Maintanuon - Spring 2016 \$4,63.23 2020 CSRD Parks Trail Maintanuon - Spring 2016 \$4,63.24 \$1,00.01 \$1,68.14 completed CSRD Parks Parks \$4,430 \$4,60.01

Volunteer Days (General) - 2016 Volunteer Other: General - Admin (includes Phil/Lori) Donations - In-Kind materials and services	also in above	\$15,422.05	\$5,553.00 \$48,822.14 \$4,604.94	completed 2016 2016	STA subsidized/Volunteer/in-kind Admin - Volunteer in-kind not in projects above From: Master STA Sponsor Contributions Date					
Sub-Total	\$266,497.84	\$50,227.93	\$157,924.27	*doesn't include	GST	8248.4	1171.5	184540	52863	38
2016 Projects Total Number (To Date)										
Partner Funding	\$266,497.84									
STA Funding	\$50,227.93									
In-Kind/Volunteer	\$157,924.27									
Total Project Value	\$474,650.04									
Number of Projects	70									
Number of Partners	75				2016 Project Funding	(To Date	e)			
New Trails	10					1.0 540	-,			
New km	8248.4	metres								
Repaired km	1171.5	metres								
Maintained km	184540	metres								
New boardwalks and bridges	12									
Trail stiles	1									
New stairs	3	sets								
New signs	383									
Planned km	52863	metres	In-	Kind/Voluntee						
Conservation/Access Management Projects	9			\$157,924.27	_					
Strategic Plans	1			33%						
From 2016 Volunteer Log:								Dev	the set F ound in s	
Total Individual Volunteers	344								rtner Funding 266,497.84	
Total Volunteer Days	70							\$	56%	
Total Individual Youth	72							r i	30%	
Interpretive and Information Events	16									
Total Youth Days (in above)	9									
Total Hours	3737.65									
Total Value	\$56,064.75									
Additional Professional Volunteer Hours	1602.38									
Additional Professional Volunteer Value	\$48,822.14									
Total In-Kind Volunteer Hours	5340.03				A Funding 50,227.93					
Total In-Kind Volunteer Value	\$104,886.89				11%					
In-Kind Materials & Services (from tracking records)	\$4,604.94									
In-Kind Balance (charge out value equivilant)	\$48,432.44									
Total In-Kind Combined	\$157,924.27	-								



The Shuswap Trail Alliance Program Budget¹: Shuswap Trail Strategy 2017 PROJECTION

Last Revision: February 22, 2017		
	2017	
Revenues	Budget	Notes:
STA Investment	\$ 66,000.00	STA funding investment
STA Memberships	\$ 4,000.00	individual & corporate combined
STA Donations	\$ 14,000.00	general individual & corporate combined
STA Fundraising	\$ 46,000.00	Feb fundraiser, Build-A-Metre Campaign
Regional Partners		CSRD, Municipalities, Tourism
CSRD - Operational Funding	\$ 40,000.00	grant
Salmon Arm - Operational Funding	\$ 40,000.00	grant
Enderby/NORD Area F - Op Funding	\$ 10,000.00	grant
Other - Op Funding	\$ 5,000.00	grant - Sicamous
CSRD Parks - Trail Development ³	\$ 46,000.00	trail projects & planning
Salmon Arm - Trail Development ³	\$ 30,000.00	trail projects & planning
Other Municipal/Regional - Development ³	\$ 20,000.00	Enderby, NORD F, Sicamous, Chase, etc.
Salmon Arm Municipal Hotel Tax	\$ 7,500.00	for web, guide, and trail signage updates
Shuswap Tourism	\$ 2,500.00	trail guide updates
Other Funds	\$ 2,400.00	Bank interest, dividends, LASS sub-lease
Grants: BC Community Gaming Grant		Direct Access Grant
Grants: Non-Government		Various
Horse Council BC & BCHBC	\$ -	Equestrian trail grants - provincial and local
Invasive Species Council Grant	\$ 200.00	Invasive Species volunteer grants
RBC Blue Green Grant	\$ 1,000.00	RBC Community Grant
SASCU Community Grants	\$ 500.00	SASCU Credit Union Community Grants
Shuswap Community Foundation	\$ 3,600.00	SCF Grant Request
Grants: Other Provincial/Federal		
Canada Summer Jobs	\$ 23,556.65	Grant Application for 3 students
BC Rural Dividend Program	\$ 9,800.00	MFLNRO BC
Rec Sites and Trails BC	\$ 15,000.00	2017 Projects & Reg Stgy Support Request
BC Parks	\$ 2,500.00	PEFund Target
Additional Funding	\$ -	for Regional Trail Strategy (Gas Tax)
Sub-Total	\$ 389,556.65	

Expenses Operations

Operations			
Accounting and Bookkeeping	\$	3,000.00	BDO review, 2017 in project admin
Administration	\$	-	support contracts
Amortization Expense	\$	-	
Association Memberships	see	Incorp fee below	ORC, IMBA
Bank Charges and Interest	\$	350.00	
Business Operations (& Stewardship)	\$	55,000.00	40 hours/week at \$25/hr + benefits
Computer	\$	3,900.00	supplies under \$500, plus 2017 upgrades
Conferences	\$	1,000.00	Provincial Conferences
Coordination & Management	\$	68,000.00	36 hours/week at \$30/hr + benefits
Incorporation Annual Fees & Memberships	\$	520.00	includes Association Memberships above
Insurance	\$	9,400.00	liability, contents, equipment, directors
Internet/Website	\$	850.00	domain URLs, server host
IT Service	\$	300.00	
Legal Services	\$	-	in-kind
Marketing & Communications	\$	2,000.00	mailings, displays, advertising, promo events

\$	1,500.00	also in community consult
	250.00	Project & Resource Offices
	900.00	
	1,000.00	includes report and publication printing
\$	450.00	
\$	2,800.00	Wildlife/Danger tree, safety, skills training
\$	-	programs, huts, etc (on hold)
\$	12,000.00	Workshop & Office
\$	16,000.00	Feb Fundraiser expenses
\$	-	in Rent & Utilities
\$	3,200.00	Telus & cell phones
\$	2,000.00	
otal \$	184,420.00	1
	-	
\$	9,900.00	Regional Trail Strategy facilitation
otal \$	9,900.00	
	,	1
\$	2,500.00	Consultations and Environmental Screenings
	,	
···· <u> </u>	_,	1
\$	-	on hold
	rail development	materials, targeted support, trailreport.com
		combined with Project Admin & Manager
	-	training, materials, trail shirts
	1,000100	1
\$	500.00	community projects
¥	000100	web upgrade, guide/map updates
otal \$	500.00	
	000100	1
\$	1.800.00	incl additional chain saw & brush saw
		hand tool replacement
	-	budgeted in General Trail Building
	500.00	safety review/restocking/equipment PPEs
	000.00	sarcty review/restooking/equipment in Es
\$	-	includes maintenance and renair
\$	- 8 000 00	includes maintenance and repair
\$	- 8,000.00	includes fuel, maintenance, repair
\$ \$	-	includes fuel, maintenance, repair on hold
\$ \$ in	- trail developer	includes fuel, maintenance, repair on hold trail planning projects
\$ \$ in \$	trail developer 9,000.00	includes fuel, maintenance, repair on hold trail planning projects materials, equipment rental, etc
\$ \$ in \$ \$	- trail developer 9,000.00 51,000.00	includes fuel, maintenance, repair on hold trail planning projects materials, equipment rental, etc technical specialist contracts and wages
\$ in \$ \$	- trail developer 9,000.00 51,000.00 74,000.00	includes fuel, maintenance, repair on hold trail planning projects materials, equipment rental, etc technical specialist contracts and wages seasonal crew (2017 target: 3 seas/3 summer
\$ in \$ \$ \$ \$	- trail developer 9,000.00 51,000.00 74,000.00 35,000.00	includes fuel, maintenance, repair on hold trail planning projects materials, equipment rental, etc technical specialist contracts and wages seasonal crew (2017 target: 3 seas/3 summer 40 hours/week at \$25/hr + benefits (12 mths)
\$ in \$ \$ \$ \$ \$ ir	trail developer 9,000.00 51,000.00 74,000.00 35,000.00 wages above	includes fuel, maintenance, repair on hold trail planning projects materials, equipment rental, etc technical specialist contracts and wages seasonal crew (2017 target: 3 seas/3 summer 40 hours/week at \$25/hr + benefits (12 mths) included in budget wage calculations
\$ in \$ \$ \$ \$ \$ ir ir ir	- trail developer 9,000.00 51,000.00 74,000.00 35,000.00 n wages above	includes fuel, maintenance, repair on hold trail planning projects materials, equipment rental, etc technical specialist contracts and wages seasonal crew (2017 target: 3 seas/3 summer 40 hours/week at \$25/hr + benefits (12 mths) included in budget wage calculations health plan begun in 2016
\$ in \$ \$ \$ \$ ir ir \$	- trail developer 9,000.00 51,000.00 74,000.00 35,000.00 wages above wages above 400.00	includes fuel, maintenance, repair on hold trail planning projects materials, equipment rental, etc technical specialist contracts and wages seasonal crew (2017 target: 3 seas/3 summer 40 hours/week at \$25/hr + benefits (12 mths) included in budget wage calculations
\$ in \$ \$ \$ \$ \$ ir ir ir	- trail developer 9,000.00 51,000.00 74,000.00 35,000.00 n wages above	includes fuel, maintenance, repair on hold trail planning projects materials, equipment rental, etc technical specialist contracts and wages seasonal crew (2017 target: 3 seas/3 summer 40 hours/week at \$25/hr + benefits (12 mths) included in budget wage calculations health plan begun in 2016
	\$ \$ \$ \$ \$ \$ \$ \$ \$ \$ \$ \$ otal \$ \$ otal \$ \$ otal \$ \$	\$ 250.00 \$ 900.00 \$ 1,000.00 \$ 450.00 \$ 2,800.00 \$ 2,800.00 \$ 12,000.00 \$ 16,000.00 \$ 16,000.00 \$ 2,000.00 otal \$ 2,000.00 otal \$ 9,900.00 otal \$ 9,900.00 \$ 2,500.00 otal \$ 2,500.00 \$ 2,500.00 \$ 2,500.00 \$ 3,200.00 \$ 184,420.00 \$ 2,500.00 \$ 3,200.00 \$ 184,420.00 \$ 3,200.00 \$ 1,500.00 \$ 1,800.00 \$ 1,800.00 \$ 1,500.00 \$ 1,500.00 } 1,500.00 \$ 1,500.0

Expenses Combined Total	389,520.00
Surplus / Deficit	\$ 36.65

Shuswap Trails Project WORKSHEET 2017 DRAFT



							▼ ∎ ∎			
Reserve Accounts	Partner Funding	STA Funded	In-Kind	Status	Partners	New m	Fix m	Maintain m	Plan m	Signs
n/a CRA - GST - ITC's 50% rebate (Payable)	\$729.06			in reserve	CRA					
17 Sicamous Greenway Signs	\$6,592.16			in reserve	District of Sicamous/STA for sign printing					
19 Enderby Splats'n Riverwalk Extension Plan	\$1,714.32			in reserve	City of Enderby, Splats'n, BC Healthy Comm					
03 Program Development (Nature Education)	\$2,350.00			in reserve	Shuswap Community Foundation					
02 Scatchard Mtn Trail Plan	\$2,231.77			in reserve	David Lepsoe, Village of Chase					
35 Shuswap Trail Legacy Fund (Design & Printing)	\$114.24			in reserve	Shuswap Community Foundation					
04 South Canoe: MTB Play Area	\$1,300.00			in reserve	Tim Robinson Fund					
12 TrailRider Fund	\$3,086.38			in reserve	Donations, SASCU, SCF, BC Parks, Debra Mc	Donald				
White Lake Trail Stewardship	\$140.00			in reserve	CSISS Grant					
Decem	ve Total \$18.257.93			_						
Reserv	e lotal \$16,257.95			-						
Projects (Confirmed): 2017	Partner Funding	STA Funded	In-Kind	Status	Partners	New m	Fix m	Maintain m	Plan m	Signs
Eagle Pass Mountain - Trail Upgrade Plan	see BCRDF			confirmed	Splatsin/BCParks/RecSites/EVSC/SicATV/Tolk	0				
04 Farrell's Field Trail - Build	\$15,395.37			2017	CSRD Parks (PO#6569 postponed)	162	1493	1		18
Hunakwa Lake Portage Trail - Plan	see BCRDF			confirmed	BC Parks/STA/Stewards	.02		1	2000	
Rubberhead - New Downhill Trail Plan	see BCRDF			confirmed	SBikeClub/Rec Sites/CanoeFP/StellaJones	4000			2000	4
North Fork Wild - Group Shelter			SOLF	2017	SOLF/SD83/CSRD Parks/STA					
Sicamous Greenway Signs - plan/design 2017	\$20,000.00			plan/design	Dist of Sicamous PO# n/a Shawna					52
05 Shuswap Regional Trail Strategy Roundtable	\$9,900.00				Rec Sites/CSRD/ST/Lks Div/Fraser Basin					
07 Shuswap Trail Planning 2017 (BCRDF)	\$9.809.19	\$10.248.56	\$11.094.03	2017	BCRIF/STA/Regional Partners				78000	
Skimikin Lake Rec Site: Perimeter Trail - Plan	see BCRDF	• · · · ,= · · · · · · ·		confirmed	EQ Trails/BC Rec Sites Trails			1	1000	
ISKIMIKIN LAKE REC SILE. PENMELEI ITAII - PIAN				2017						
South Canoe Trails: Upgrades 2017 - General				2017	City SA/Rec Sites/SC Advisory Partners					
				2017	City SA/Rec Sites/SC Advisory Partners					
	Total \$55 104 56	\$10 248 56	\$11.00/.03			4162	1/03		81000	74
	Total \$55,104.56	\$10,248.56	\$11,094.03			4162	1493	0	81000	74
	Total \$55,104.56 Partner Funding	• •	\$11,094.03			4162 New m	1493 Fix m	0 Maintain m	81000 Plan m	74 Signs #

		Farmer Funding	STAFundeu	III-KIIIU	Status	Faithers			Mannann m	i lan m	
1503	Adams River Pictographs				in progress	BCParks/LSIB/ALIB/Chase					
1505	BC Parks: Planning (General)				ongoing	BCParks/STA/Stewards/Sexq Lakes Div					
	Business Plan Update (STA)				2017 finish	STA/CFShuswap/Partners					
1447	Chase: General				ongoing	Chase/Stewards					
1708	CSRD Trail Planning: General				in progress	CSRD Parks					
1639	Eagle River Nature Trails: Trailhead Plan				in progress	BC Parks/STA					
1441	Enderby/NORD Area F Planning: General				ongoing	Enderby/NORD-F/Grindrod Park					
1519	Enderby Splats'n Riverwalk Extension Plan (signs)	see reserve			in progress	Enderby/Splats'n/BCHealthyCom/STA					10
1303	Experience Development: Nature Education	see reserve			ongoing	SCF/SOLF/SD83/OutdoorEdCircle					
	Experience Development: Tourism				ongoing	ST/EDS/Operators/ST6/AdamsRFAM					
1433	Glenemma Trail System (Plan)	\$2,705.75			in progress	CSRD Parks PO#3797				3500	
1449	Healthy Communities (Shuswap)				ongoing	IHA and Regional/Municipal/NGO partners					
1200	Larch Hills Non-Winter Advisory & Plan				ongoing	LHNS, Rec Sites Trails, BC Parks, etc					
1451	Larch Hills Traverse: General				ongoing	LHT Spring Clean up and sign fix			38000		
1641	Lee Creek Trail Plan	see BCRDF			in progress	NS Lions Club					
	Onyx Creek Falls Trail - Plan	see BCRDF			in progress	CSRD Parks/NSStewards/NS Lions Club					
1504	Owlhead Access Management Plan	see BCRDF			in progress	Splatsin/BCParks/RecSites/EVSC/SicATV/Tolk	D			8000	
1606	Patagonia - Torres del Paine Collaboration				ongoing	AMA Torres del Paine/CONAF/TRU					
	Roots & Blues Bridge				in progress	SCIP/Roots&Blues/Browne-Johnson					
1640	Rose-Swanson Trail Signs - Armstrong				in progress	Armstrong Trail Society					
1637	Salmon Arm - Bastion Bypas Greenway	\$3,317.66			finish 2017	City SA PO#42529		80			7
1530	Salmon Arm - Bike (& School) Connectors Plan	\$2,366.75			finish 2017	City SA PO#40218				30000	1
1305	Salmon Arm - Greenway Planning: General				ongoing	City SA/Greenways/Stewards					
1636	Salmon Arm - Little Mountain to 33 St SE	\$2,748.81			finish 2017	City SA PO#42530		125			1
1531	Salmon Arm - Raven to Park Hill Plan 2015	\$2,674.60			finish 2017	City SA PO#40219					
	Shuswap Okanagan Rail Trail Initiative	• •				Splatsin/ALL PARTNERS/TOTA				50000	
	-				1 . 3	•			• •		

1635 Shuswap Trail Legacy Fund (Design & Printing)		see reserve			in progress	Shuswap Community Foundation					
1710 South Canoe Upgrades - General 2017 (Voly)											
1453 Stewardship Program: General					ongoing	STA/Stewards					
1430 Trail Counters					on hold	STA subsidized/CSRD Parks/Rec Sites					1
1312 TrailRider Fund					ongoing	Debra McDonald/SCF/SASCU/BC Parks/Frs					1
1703 Trail Inventory Map Update 2017						STA/CSRD GIS/Rec Sites					
1701 Trail Crew - General						STA subsidized					1
1425 Trail Maintenance - General					ongoing	STA subsidized/Volunteer/in-kind			20000		1
1709 Trail Planning - General (non-funded)					ongoing	STA subsidized/Volunteer/in-kind					
1308 Trail Signs: General (repairs and finishes)					ongoing	STA/Stewards					10
1711 Volunteer Days (General) - 2017		also in above			in progress	STA subsidized/Volunteer/in-kind					1
1699 Volunteer Other - General 2016 (YE Dump)					in progress	STA subsidized/Volunteer/in-kind					1
1702 Volunteer Other - General 2017 (YE Dump)											
											1
	Sub-Total	\$13,813.57	\$0.00	\$0.00	*doesn't include	GST	Ō	205	58000	91500	28

	2017 Priorities										
	Project Priorities 2017 (funding available but	Partner Funding	STA Funded	In-Kind	Status		New m	Fix m	Maintain m	Plan m	Signs #
	unconfirmed, pending, or to be applied for)										
	Canada Summer Jobs 2017	\$23.556.65	\$6.048.00		applied for	CSJ Grant					
1700	Computer and Field Tablet Upgrade 2017	\$3,600.00	\$400.00	\$4,400.00	applied for						
	CSRD Parks Trail Maintenance - Spring 2017	\$9,000.00			to be guoted	CSRD Parks PO#5825			64300		
	CSRD Parks Trail Maintenance - Fall 2017	\$6,500.00				CSRD Parks PO#6557			64300		
	Eagle Valley Alpine Trail Access Management Plan	see RSTBC plan	proposal		applied for	Splatsin/BCParks/RecSites/EVSC/SicATV/Tolk	0				
	Get Youth Working Program				to apply for	Province of BC					
	Haines Creek - Planning 2017	\$2,000.00			to be quoted	CSRD Parks/SMClub/STA/SORE/Roundtable					
	Inner Shuswap - Trail Planning 2017	\$5,000.00			to be quoted	CSRD Parks/STA/TrailStewards					
1450	Joss Pass and Mountain - Plan				quoted	Roundtable/Splatsin/RSTBC/STA				7000	
1631	Larch Hills Nordic - Summer Use Trail Repairs (Wet Fixes)	\$2,319.28			to confirmed			175			
	LHT Cedar Circle (North Hub)	see BCRDF			applied for	STA/Rec Sites Trails/CanoeFP/LHNS/SO!	5200			6000	6
	LHT Top-of-the-Sic Connector	see BCRDF			applied for	STA/Rec Sites Trails/CanoeFP	2700				6
1706	Malakwa Community Park - Bike (Ph2)	\$7,000.00			to requote	CSRD Parks/Malakwa Comm Assoc	350				
1529	Mt Tuam Trails (Blind Bay) - MTB features 2017	\$4,000.00			to be quoted	CSRD Parks	200				
	MTBike Trail Mini-Guide				applied for	Shuswap Tourism/TOTA/SBClub/SA-MRDT					
	North Fork Wild - Historic Pack Trail	see BCRDF			applied for	SOLF/SD83/CSRD Parks/STA	1400				
	RSTBC 2017 Trail Building Support				to be quoted	RSTBC/STA/Various Partners					1
	RSTBC 2017 Trail Planning Funding Proposal	\$20,000.00			submitted						
633	Rose Clifford Community Park				hold to 2017	CSRD Parks ?? PO#6877???					
640	Rose-Swanson Trail Signs - Armstrong				to be quoted	Armstrong Trail Society					
	Ross Creek Trail Assessement & Plan				to be quoted	CSRD Parks					
	Rubberhead Climb Trail (Dickson Line)	see BCRDF			applied for	SBikeClub/Rec Sites/CanoeFP/StellaJones	2000				4
	Salmon Arm Sign Additions 2017	\$5,000.00			to be quoted	City SA					1
	Salmon Arm Trail Maintenance - Spring 2017	\$5,000.00			Invoiced	City SA PO#41405			31910		
	Salmon Arm Urban Connector Additions 2017	\$10,000.00			to be quoted	City SA					
1532	Salmon Arm West Bay/Peter Janyk Plan 2015	\$7,000.00	for engineering of	desian	quoted	City SA/ALIB/NIB/SN/SABNES/Swtz/CP/MoT					
	Shuswap Trails Infrastructure Project 2017 (BCRDF)	\$98,061.43	\$35,615.02	\$14,665.03	submitted	BCRIF/STA/Partners Various	15000		1 1		33
309	Sorrento Hwy West Trail: Plan	÷00,000	+20,0.0.0L	\$2,000.00		Sorrento Comm Assoc/MoT/CSRD/BJSurvey			1 1	580	
	South Canoe - Mo Bedda Mo Budda	see BCRDF		,_,	required	City SA/Rec Sites/SC Advisory Partners	2400				
	South Canoe - Toby Trot EQ Loop Extension	see BCRDF			required	City SA/Rec Sites/SC Advisory Partners	2400				
	Total	\$223,037.36	\$42,063.02	\$21,065.03	*doesn't include	GST	34350	175	160510	13580	55

Additional Project Priorities (funding needed)	Partner Funding	STA Funded	In-Kind	Status	Partners	New m	Fix m	Maintain m	Plan m	Signs #
Balmoral Trails - Upper Logging Reroutes				monitor	BCTS/CSRD Parks		500			4
Cress Creek Trail: Upgrades				to be quoted	City SA		700			
CSRD Parks Trail Maintenance - BBWL Stiles	\$6,000.00			to be quoted	CSRD Parks/Trail Stewards		8000			4
CSRD Parks Trail Maintenance - Rein Ck sign&wet	\$6,000.00			to be quoted	CSRD Parks		150			6
Eagle River Nature Trails - Picnic Shelter & signs				to be quoted	BC Parks PEF					3
Enderby Cliffs - Reeves Lake Reroute Plan				to be costed	BC Parks/Splatsin				3000	
Herald Park - Upper West Trail Plan	\$1,260.00			apply to PEF	BC Parks, BC Rec Sites, CSRD				1000	
Larch Hills Traverse - Phase 2 Sections					see capital projects					
- LHT Ida View Connector	\$162,000.00			estimate		9000			9000	8
- LHT North Hub Bypass	\$11,000.00			estimate		600			600	2
627 North Fork Wild - Boardwalk Posts 2016	\$4,000.00			quoted	CSRD Parks					
Salmon Arm Trail Maintenance - Fall 2017	\$5,000.00			required	City SA PO#41405			31910		
202 Scatchard Mtn Trail - Rocky Road Build	\$20,000.00			required	David Lepsoe/Village of Chase/ALIB/NIB	1000				4
Shuswap Trail Sign Design UPDATE	\$2,500.00			required	STA/RSTBC					
Shuswap Trails Website UPDATE	tbd			required	STA/Shuswap Tourism/Elahoda					
South Canoe Middle South - SW Trails	tbd			required	Rec Sites/City SA/Community	1500				
310 Syphon Falls/Gayle Creek - Build	tbd	need Sec 57		required	City SA	300	459			
Trailhead Info Sign Update: Secw/TReport/PlayCGo	\$16,362.00			required	STA/Secwepemc/CSISS					65
312 TrailRider	\$6,476.43			required	SAFire, Rotary, Community, BC Rehab					
Upper Seymour Paddle Trail - Plan	\$3,000.00			apply to PEF	BC Parks/STA/Stewards				10000	
Upper Violet Creek - Treebeards Repair Plan	\$2,184.00			apply to PEF	BC Parks/Rec Sites/LHNS				1800	
314 Upper Violet Creek (Larch Hills): Stiles Finish	tbd			required	BC Parks/Rec Sites/LHNS/SCF/NonWtrAdvs					
				_						
Ti	otal \$245,782.43	\$0.00	\$0.00	*doesn't include	GST	12400	9809	31910	25400	96



The Shuswap Trail Alliance: Background Brief

February 14, 2017

The Shuswap Trail Strategy. . .

Weaving the Shuswap green for generations – in a spirit of respect, cooperation, and stewardship

The Shuswap Trail Strategy is a regional multi-stakeholder initiative working to establish the entire Shuswap watershed as a united destination trail center known for its active lifestyle, vibrant culture, natural beauty, and commitment to sustainable ecology. It acknowledges that well designed, signed, maintained, and promoted, a trail network is an asset of significant economic value.

The Shuswap Trail Alliance was formed in 2005 as the organizational body through which local and regional leadership work together to develop and implement the Shuswap Trail Strategy – as First Nations, Provincial and local governments, business, and community stewardship organizations and individuals.

A 2-year feasibility study and regional consultation was completed in 2006, and a strategic business plan was completed in November 2007 to guide the direction of the Alliance. A major regional effort to update the trails strategy as part of a wider recreational access management plan was completed in December 2015 in partnership with the Lakes Division of the Secwepemc First Nation. It includes the creation of a region-wide leadership Roundtable to guide future trail planning. (See: The Shuswap Trails Strategy, vs. Nov. 2016)

Since 2006, trail routes, signage, educational materials, guides, maps, and supporting services have been developed to encourage healthy, active lifestyle choices; profile local heritage and culture (with a priority on developing trails in partnership with the Secwepemc First Nation); increase opportunities for outdoor non-motorized recreational travel; build new opportunities for environmental education and ecological encounter; and establish a new driver of sustainable economic opportunity.

Simply put: the Shuswap Trail Alliance is working to park cars and get people outside, mobile, and active – engaged with their communities and the natural world.

The five core service areas of the Shuswap Trail Alliance are:

✓ Regional Collaboration, ✓ Environmental Adaptive Planning, ✓ Trail Stewardship, ✓ Experience Development, and ✓ Capital Trail Development.

A priority for the Alliance is the creation of purpose built, sanctioned, and sustainable non-motorized greenway trails. A collaborative approach with motorized trail users has been taken, however, particularly in regard to regional strategic trail planning and access management. Through the Alliance, trails are now authorized and built to best practices in sustainable design using the provincially endorsed IMBA/Whistler Standards.

The Shuswap Trail Alliance has also taken a combined infrastructure/education/marketing approach to growing a true trails community, believing a trail is only as good as it is used and cared for. The Alliance is working in partnership with Shuswap Tourism and other regional organizations to promote the Shuswap as an emerging destination trails centre for hike, mountain bike, equestrian, Nordic, and paddle trail experiences within British Columbia. To this end, the Alliance is proud to collaborate with Shuswap Tourism, Thompson Okanagan Tourism Association, Thompson Rivers University's School of Tourism, the REDTREE Rural Tourism Project, the Provincial Mountain Bike Tourism strategy, and as a regional committee member of the Outdoor Recreation Council of BC.

- Well-designed, well-signed, well maintained, well promoted -

Shuswap Trail Milestones to Date

Using a collaborative model that involves the commitment of First Nations, local government and stewardship organizations, the Shuswap Trail Alliance has developed the organizational leadership and technical knowledge required to build and maintain a sustainable, world class trail network throughout the region.

(continued p. 2. . .)



The Shuswap TRAILALLIANCE

12 Successful Years. . .

The Shuswap Trail Alliance has taken on over 270 projects in the past twelve years, and written or contributed to 80 community trail plans, publications, guidelines, research reports and public documents. It's a team effort that has engaged over 200 groups, organizations and businesses; and involves 1000's of hours of volunteer time and the incredible support of a host of regional partners and sponsors. Here's a snapshot:

- Over 270 greenway trail projects valued at more than \$2.11 million in amenity assets
- 80 documented studies, publications, guidelines, and subsidized community trail plans
- 11 signature trail systems, 100 regional trails, 9 major upgrades, over 1100 signs, and 5500 route blazes
- Totalling over 110 km of new trails impacting 12 communities throughout the Shuswap
- 6 major stewardship plans, 10 adaptive environmental plans, 1 strategic business plan
- Creation of the environmental adaptive trail monitoring program (T.E.S.T.)
- A facilitated community-development model for collaboration (being copied by others)
- Development of accountable working protocols with Secwepemc Nation leadership
- Research and development of regional trail, sign, and environmental design standards
- Collaboration with Shuswap Tourism on destination marketing and development
- Unprecedented provincial attention as an emerging leader in regional development
- Leveraged National and International film and magazine media exposure for the region
- Over \$2,250,000 in leveraged cash investments distributed throughout nine regional communities, including over \$240,000 raised at the February Fundraiser since 2007
- Plus an additional matching \$1,930,000 in local community in-kind investment and leadership
- Creation of the regional Trail Stewardship Program and <u>trailreport@shuswaptrails.com</u> hotline
- More than 270 volunteer trail stewardship events totalling 18,000 hours valued at over \$300,000
- Assembled equipment valued at over \$40,000 to support future volunteer trail work
- Local employment and work experience training for over 100 people since 2006
- Over 200 local business sponsors (includes 30 milestone partners donating over \$10,000+ each)
- Establishment of <u>www.shuswaptrails.com</u> as the regional online trails guide
- Sixth edition printing of the Shuswap Trails guide with Shuswap Tourism
- Support for the Shuswap Outdoor Learning Foundation, TrailRider, and Trail Mix Art programs
- And leadership support for experiential eco-tourism, ecological education, active transportation, recreation, and healthy community planning

The Shuswap Trail Alliance was recognized as the 2012 BC Parks Volunteer Organization of the Year, and is a recipient of the Queens Diamond Jubilee Award.

Partners and Sponsors

The Shuswap Trail Alliance acknowledges the Milestone contributions (\$10,000 or more) of Western Economic Diversification Canada, Services Canada, the National Trail Coalition Federal Trail Fund, the Province of British Columbia including Recreation Sites and Trails BC and BC Parks, the Southern Interior Development Initiative Trust, the Columbia Shuswap Regional District Areas C, D, E, & F, the City of Salmon Arm, the District of Sicamous, North Okanagan Regional District Area F, the City of Enderby, the Village of Chase, Shuswap Tourism, Salmon Arm Savings and Credit Union, the Rotary Club of Salmon Arm, Community Futures Shuswap, Thompson Rivers University, the Shuswap Community Foundation, BC Healthy Communities, Shuswap Lady Striders, Backcountry Horsemen of BC, Mountain Equipment Coop, BC Parks Community Legacy Fund, over 200 regional businesses including Skookum Cycle and Ski, Waterways Houseboats, Twin Anchors Houseboats, Lakeside Insurance, EZ Rock Radio, the Salmon Arm Observer, Stella-Jones, and Tim Hortons, and the 100s of individuals and volunteers from around the Shuswap who are helping to make our communities healthier places to live.

Visit www.shuswaptrailalliance.com / 250-832-0102/ info@shuswaptrails.com



